Brummel Land Company

9947 E 1600 North Rd • Pontiac, Illinois Mark Brummel – 815-674-3006 *10000acres.com*

Sukys Farms

Will Township

Will County, IL

\$12,350/acre or \$2,856,057.50

Size 230.45 acres +/-

PIN #'s / Legal Description / Acres / Tax amount

Location The farms are located about 3 miles Southeast of Petone IL.

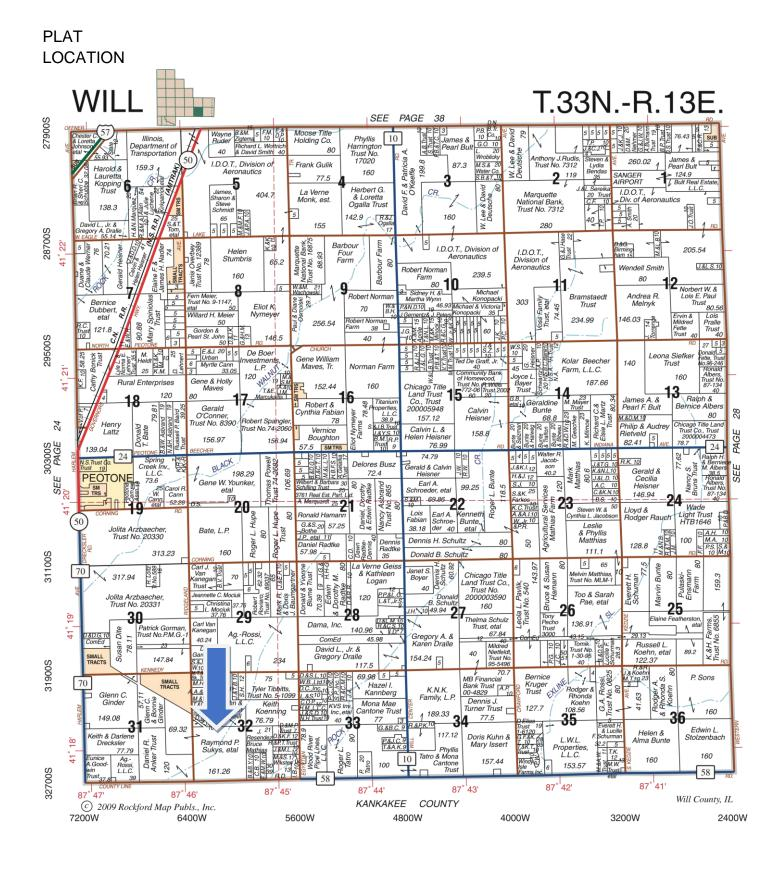
Improvements

There are no improvements on the farms.

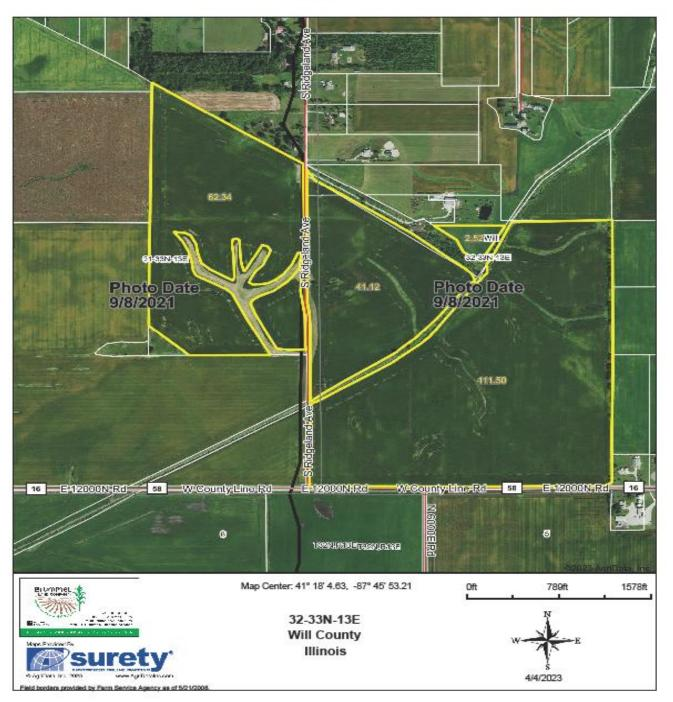
<u>Taxes</u>

Total Property Tax = \$21.31/acre

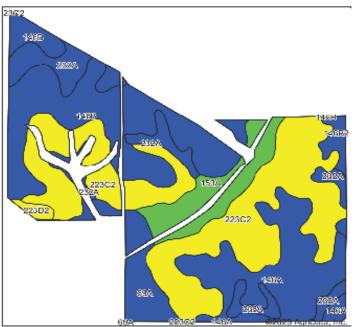
<u>Soils</u>



CURRENT FSA AERIAL MAP



Aerial Map



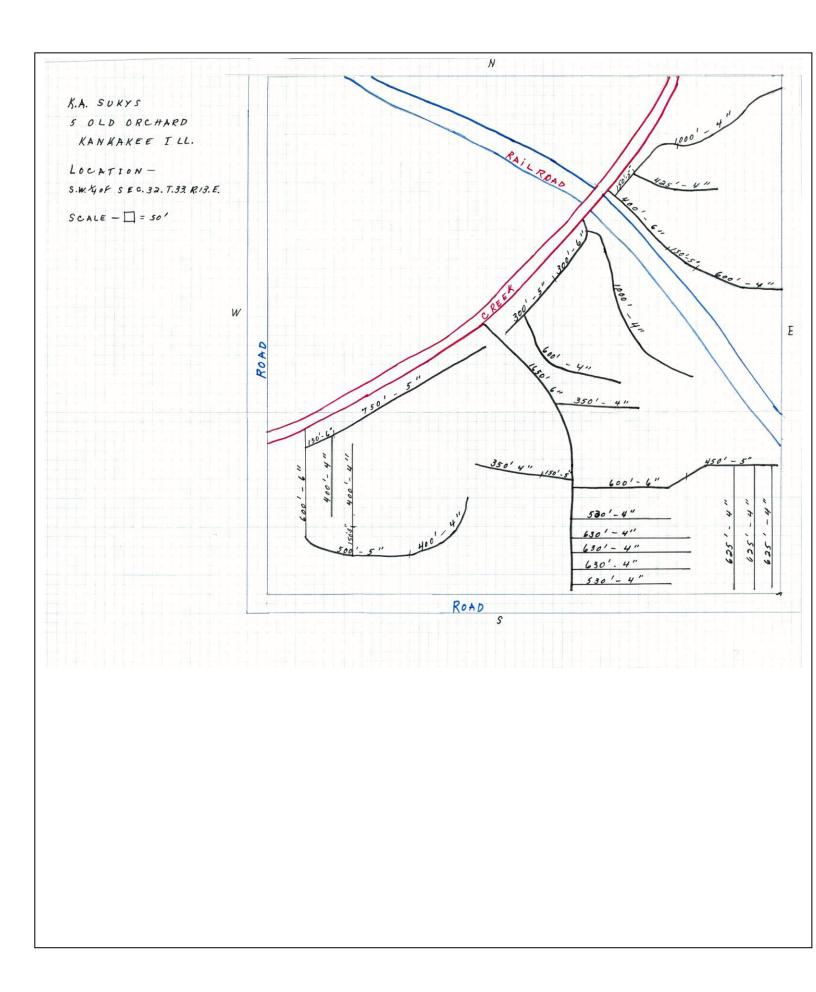
30 29 28 즐 33 16 58 12000N-Rd 6 5 ©2023 AgriData, Inc. State: Illinois County: Will Location: 32-33N-13E Township: Will Acres: 217.48 Date: 4/4/2023

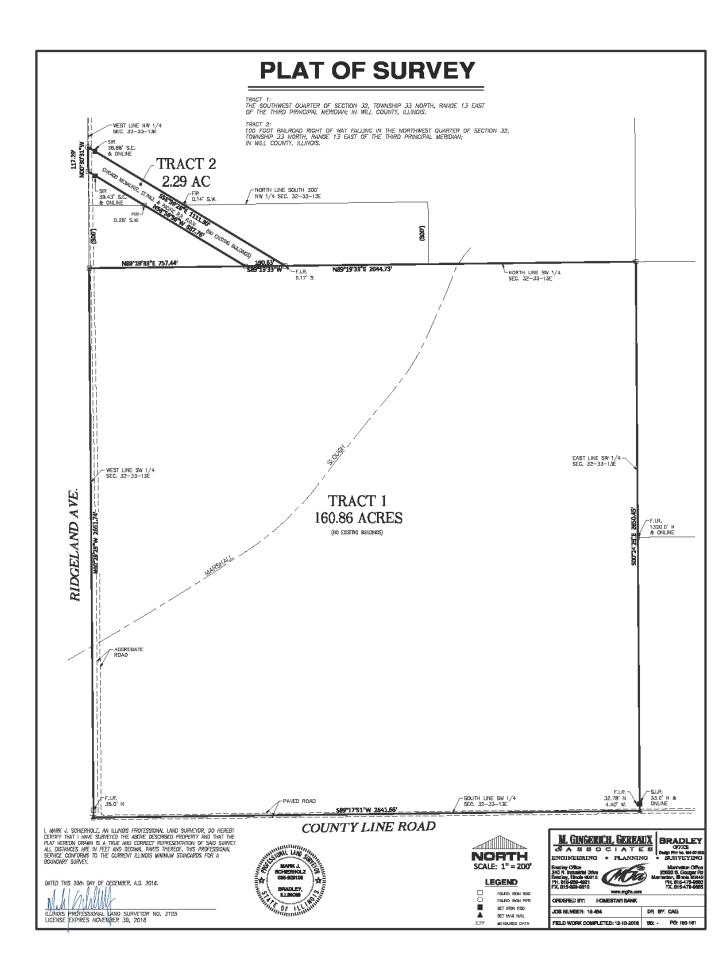


O'Ag1Dala Tro Solis data provided by USDA and NRCS. Area Symbol: IL091, Soll Area Version: 19 Area Symbol: IL197, Soll Area Version: 17 Percent of field Soli Description II. State Productivity Index Legend Crop productivity index for optimum management Code Subsoli Wheat Bu/A Oats Bu/A b Acres Soybeans Bu/A Com Bu/A rootino a Varna silt loam, 4 to 6 percent slopes, eroded **223C2 75.46 34.79 FAV **150 -48 **75 **110 **61 Ellott slit loam, 2 to 4 percent slopes **1468 49.98 23.0% FAV **166 ••54 **67 **86 **124 Elliott silt loam, 0 to 2 percent slopes 146A 35.66 16.4% EAV 168 55 68 87 125 232A Ashkum silty clay loam, 0 to 2 percent slopes 170 65 20.97 9.6% EAV 56 85 127 153A Pella slity clay loam, 0 to 2 183 136 16.47 7.6% FAV 60 70 92 percent slopes 69A Milford silty clay loam, D to 6.2% FAV 171 68 88 128 13.52 57 2 percent slopes **14682 Elliott silty clay loam, 2 to 4 3.80 1.7% FAV **160 ••52 **65 ••83 **119 percent slopes, eroded **223D2 Varna silt loam, 6 to 12 percent slopes, eroded 1.62 0.7% FAV **147 --47 **60 ••73 **108 Weighted Average 162.5 62.8 86.1 82.7 120.5

Soils Map

Table: Optimum Crop Productivity Ratings for Illinois Soll by K.R. Olson and J.M. Lang, Office of Research, ACES, University of Illinois at Champaign-Urbana. Version: 1/2/2012 Amended Table S2 B811 Crop yields and productivity indices for optimum management (B811) are maintained at the following NRES web site: <u>http://sollproductivity.nres.Illinois.edu/</u> ** indexes adjusted for slope and erosion according to Bulletin 811 Table S3 a UNF – unfavorable; FAV – favorable b Solls in the southern region were not rated for oats and are shown with a zero "0". Solls data provided by USDA and NRCS. Solls data provided by University of Illinois at Champaign-Urbana.





Brummel Land Company Mark Brummel Cellular: (815) 674-3006 Email: <u>mjbrummel@yahoo.com</u> Website: 10000acres.com

^{i i i} This farm information is offered by Brummel Land Company, information is believed accurate but not warranted, formerly Barrett & Brummel / Farm & Commercial

