Brummel Land Company

Farm and Commercial Real Estate
9947 E 1600 North Rd • Pontiac, Illinois
Mark Brummel – 815-674-3006

155 Frontage Road Farm

Channahon Township
Will County, IL
\$620,000

<u>Size</u>

31 acres +/- (per county)

Location

This parcel is located on I55 just about ½ mile south of Bluff road on the I55 frontage Road

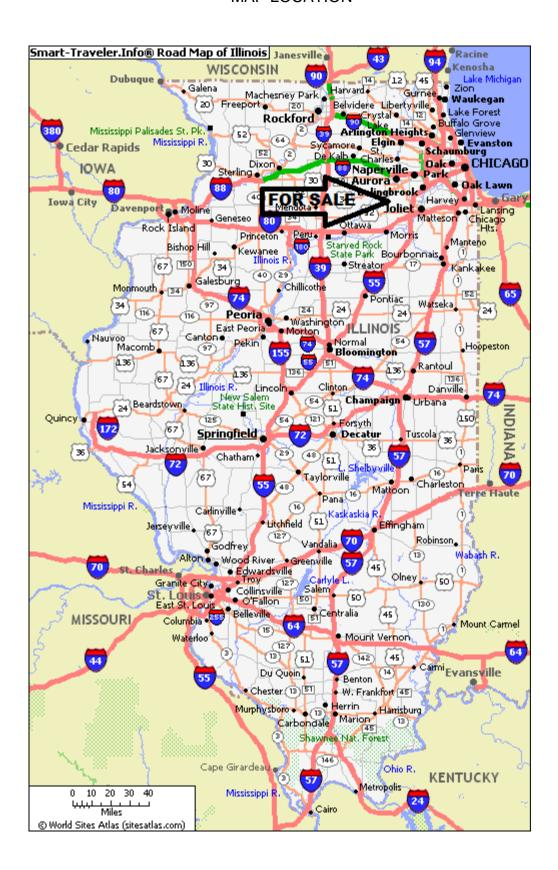
<u>Improvements</u>

There are no improvements on this farm.

Comments

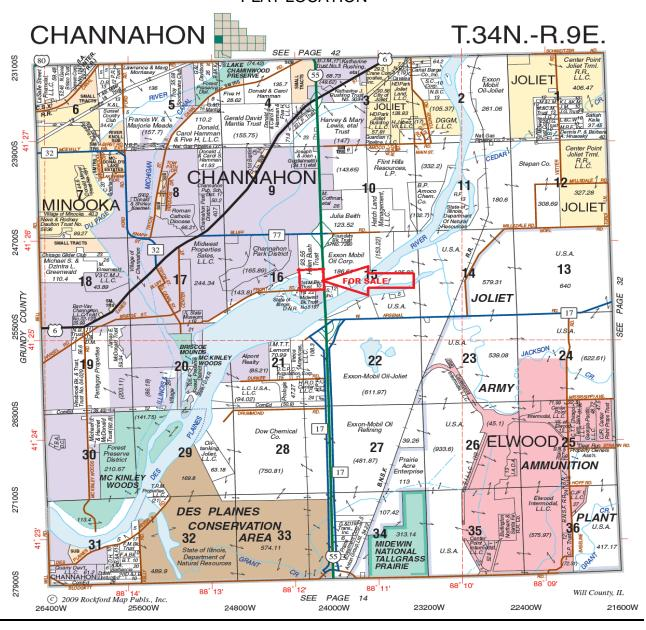
Very hard to find location with about 1000 feet of I55 visibility! Excellent location for your business!

MAP LOCATION



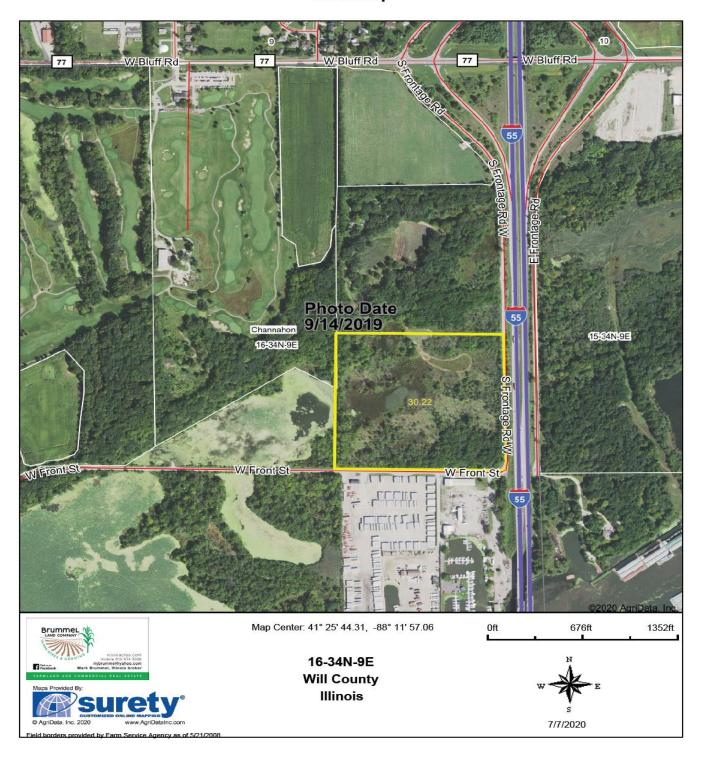
FARM

PLAT LOCATION

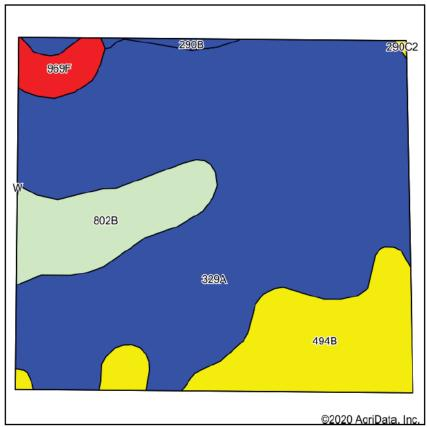


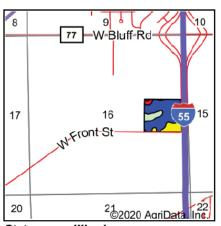
CURRENT FSA AERIAL MAP

Aerial Map



Soils Map





State: Illinois County: Will

Location: 16-34N-9E Channahon Township:

Acres: 30.22 Date: 7/7/2020







Soils data provided by USDA and NRCS.

Code	Soil Description	Acres	Percent of field	II. State Productivity Index Legend	Subsoil rooting a	Corn Bu/A	Soybeans Bu/A			Crop productivity index for optimum management
329A	Will silty clay loam, 0 to 2 percent slopes	21.31	70.5%		FAV	174	58	68	88	129
**494B	Kankakee fine sandy loam, 2 to 4 percent slopes	4.72	15.6%		FAV	**151	**50	**63	**76	**114
802B	Orthents, loamy, undulating	3.02	10.0%		CROP YIELD DATA NOT AVAILABLE					
**969F	Casco-Rodman complex, 20 to 30 percent slopes	0.81	2.7%		UNF	**94	**32	**36	**40	**71
**290B	Warsaw silt loam, 2 to 4 percent slopes	0.36	1.2%		FAV	**159	**51	**63	**81	**118
Weighted Average							50.1	59.4	75.9	112

Table: Optimum Crop Productivity Ratings for Illinois Soil by K.R. Olson and J.M. Lang, Office of Research, ACES, University of Illinois at Champaign-Urbana. Version: 1/2/2012 Amended Table S2 B811

Crop yields and productivity indices for optimum management (B811) are maintained at the following NRES web site: http://soilproductivity.nres.illinois.edu/

Soils data provided by USDA and NRCS. Soils data provided by University of Illinois at Champaign-Urbana.

^{**} Indexes adjusted for slope and erosion according to Bulletin 811 Table S3 a UNF = unfavorable; FAV = favorable

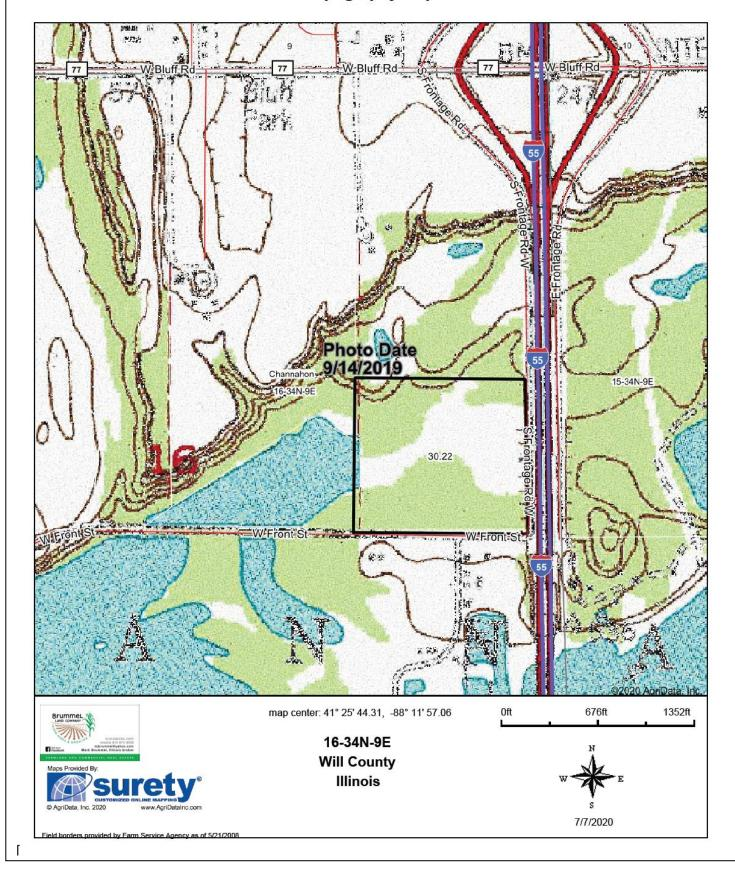
b Soils in the southern region were not rated for oats and are shown with a zero "0".

^{*}c: Using Capabilities Class Dominant Condition Aggregation Method

Topography Contours



Topography Map



Brummel Land Company Mark Brummel

Cellular: (815) 674-3006 Email: mjbrummel@yahoo.com Website: 10000acres.com

 $^{i\ i\ i}$ This farm information is offered by Brummel Land Company - formerly Barrett & Brummel / Farm & Commercial, information is believed accurate but not warranted.
