Brummel Land Company

Farm and Commercial Real Estate 9947 E 1600 North Rd • Pontiac, Illinois 815-674-3006

Arrowsmith Farm

Arrowsmith Township

McLean County, IL

\$16,350/acre or \$1,626,007.50

<u>Size</u>

99.45 acres +/- (per county)

PIN #'s / Legal Description / Acres / Tax amount

24-02-400-006 -SEC 2-23-5E S717.10' N1630.56', SE (EX WIND TOWERS GET LEGAL FROM 24-02- 400-004) 2014- 2792,3,4,5,6,7 = 43.71 acres, - \$1760.30 **24-02-400-005** -SEC 2-23-5E N913.46' SE = 55.74 acres - \$1988.32

Location

The farm is located about 2 miles Northeast of Arrowsmith IL, in McLean County IL.

Improvements

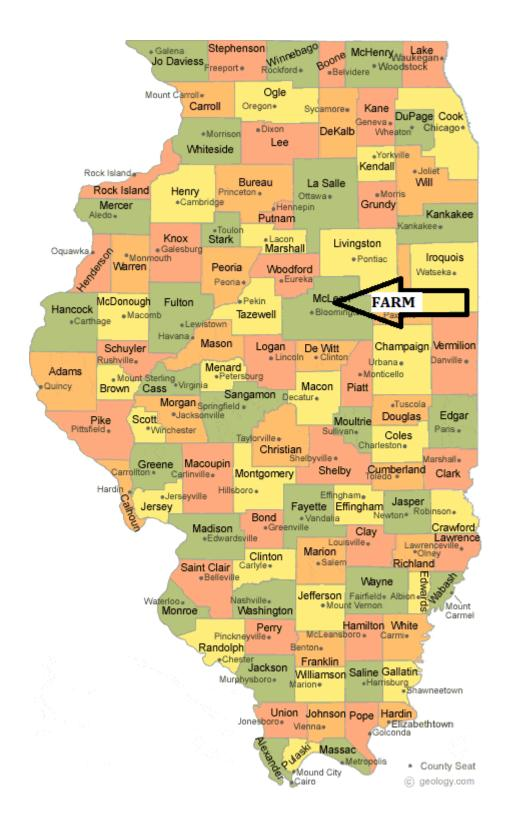
The farm has had extensive dirt work done to remove most all the waterways and fence lines cleaned up.

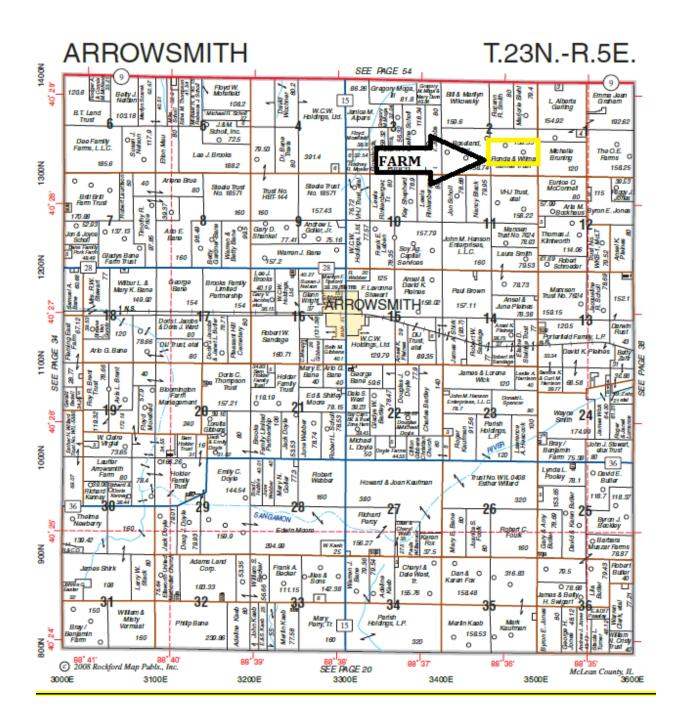
<u>Taxes</u>

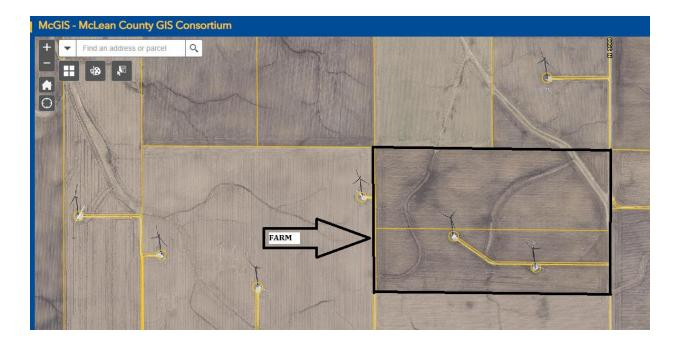
Total Property Tax = \$3,748.62 or \$37.70/acre

<u>Soils</u>

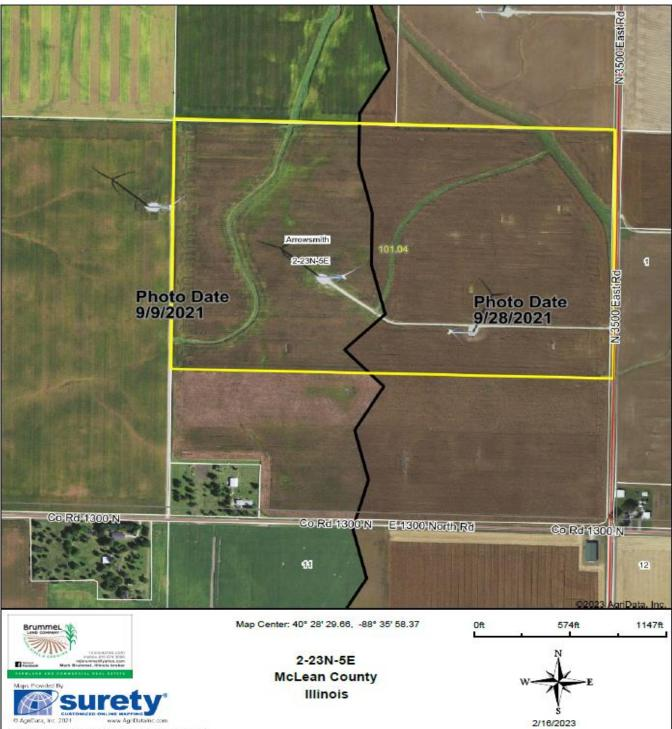
The predominant soil types on the farm are Drummer & ElPaso (721 A), and Wyanet (622). The soil classification per the <u>Bulletin 811 by the University of Illinois</u> rank the farms at an average PI (Productivity Index) of 126.5 PI.



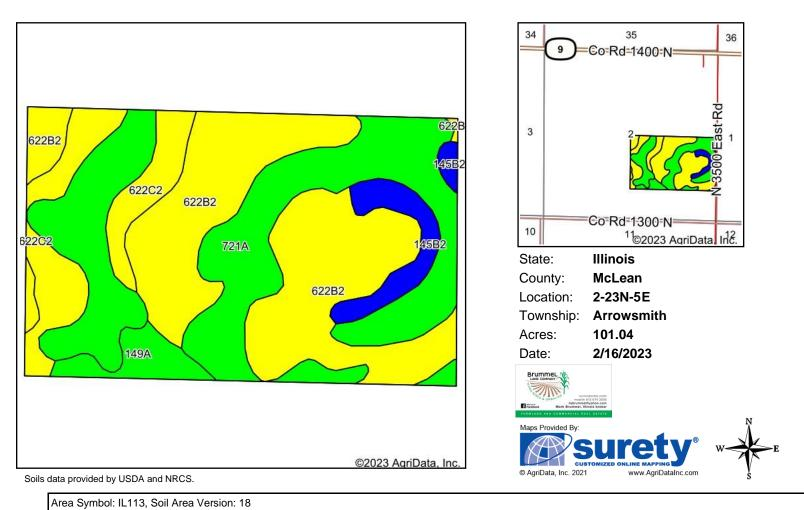




Aerial Map



Field borders provided by Farm Service Agency as of 5/21/2008.



Code	Soil Description	Acres	Percent of field	II. State Productivity Index Legend	Subsoil rooting a	Corn Bu/A	Soybeans Bu/A	Wheat Bu/A		Crop productivity index for optimum management
**622B2	Wyanet silt loam, 2 to 5 percent slopes, eroded	40.85	40.4%		FAV	**153	**50	**62	**75	**11
721A	Drummer and Elpaso silty clay loams, 0 to 2 percent slopes	38.84	38.4%		FAV	194	63	70	100	14
**622C2	Wyanet silt loam, 5 to 10 percent slopes, eroded	12.27	12.1%		FAV	**150	**49	**60	**73	**11
**145B2	Saybrook silt loam, 2 to 5 percent slopes, eroded	5.22	5.2%		FAV	**170	**54	**66	**90	**12
149A	Brenton silt loam, 0 to 2 percent slopes	3.86	3.8%		FAV	195	60	74	105	14
Weighted Average							55.5	65.5	86.3	126

Table: Optimum Crop Productivity Ratings for Illinois Soil by K.R. Olson and J.M. Lang, Office of Research, ACES, University of Illinois at Champaign-Urbana. Version: 1/2/2012 Amended Table S2 B811

Crop yields and productivity indices for optimum management (B811) are maintained at the following NRES web site: http://soilproductivity.nres.illinois.edu/

** Indexes adjusted for slope and erosion according to Bulletin 811 Table S3 *a* UNF = unfavorable; FAV =

favorable **b** Soils in the southern region were not rated for

oats and are shown with a zero "0".

Soils data provided by USDA and NRCS. Soils data provided by University of Illinois at Champaign-Urbana.

Thank you, Mark Brummel Brummel Land Company Pontiac, IL 815-674-3006 mjbrummel@yahoo.com https://www.10000acres.com/

